Wuskwatim Generating Station Monthly Compliance Report for March 2017

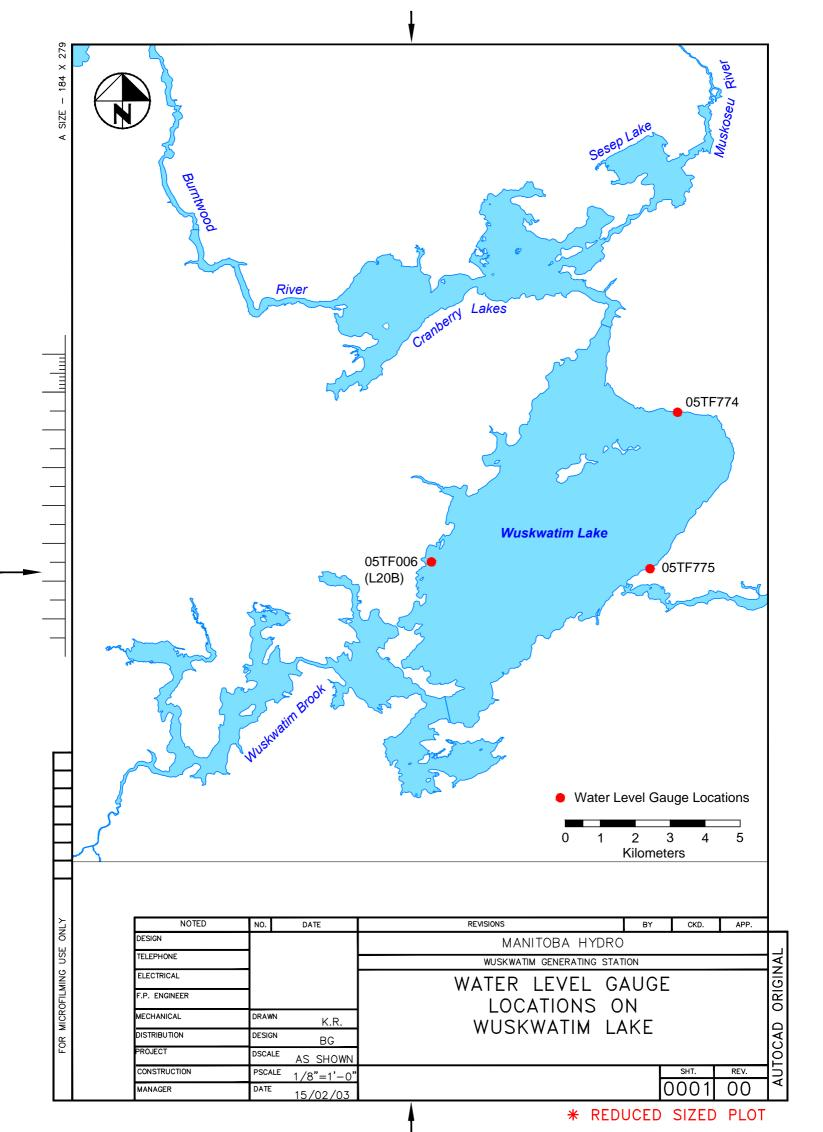
Wuskwatim Power Limited Partnership received Environment Act Licence No. 2699 and an Interim Water Power Act Licence in 2006 for the development of Wuskwatim Generating Station. Section 33 of the Environmental Act Licence for the Wuskwatim Generating Station requires regular monthly reporting on the Wuskwatim Hourly Water Level, Wuskwatim Mean Daily Water Level (with wind and wave effects eliminated) and the Birchtree Lake Daily Change in Water Level.

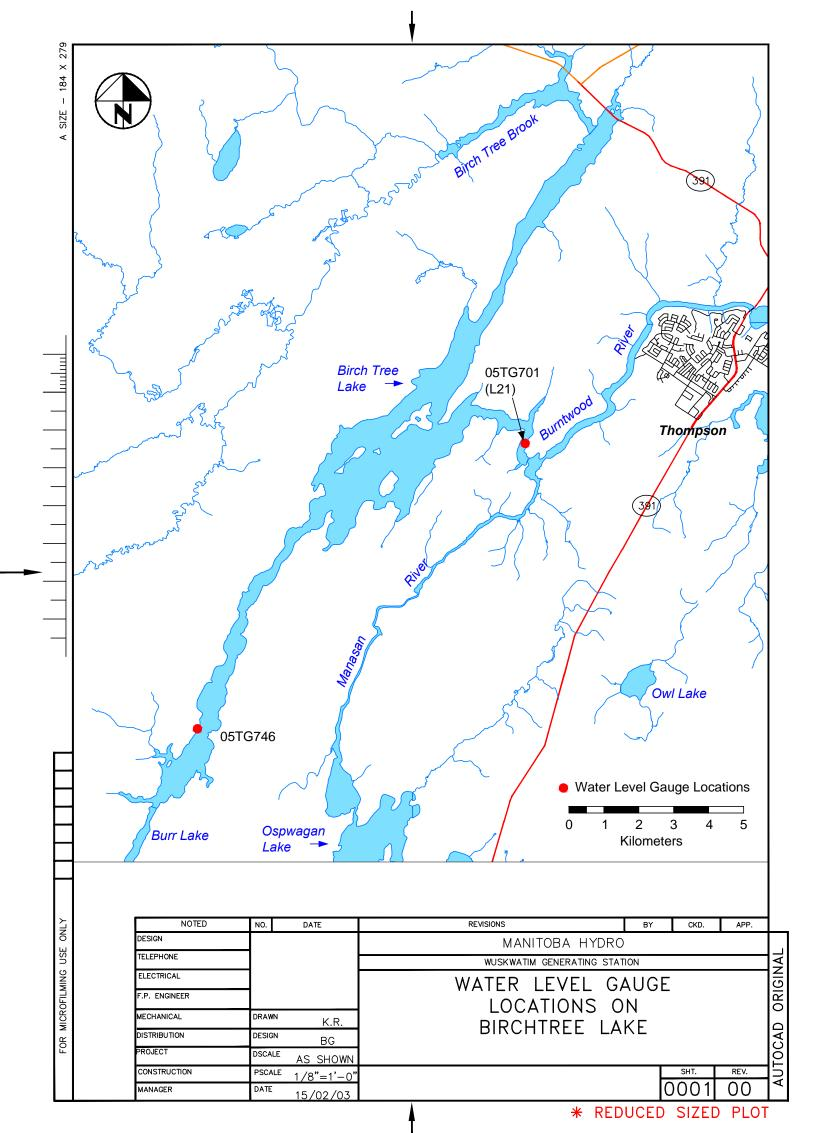
Figure 1 is a general location plan of the Wuskwatim Lake water level gauges used to generate the data for this report. Figure 2 is a general location plan of the Birchtree Lake water level gauges.

Wuskwatim Lake Hourly Water Levels ranged between 233.81 m and 234.02 m for the month of March (Figure 3).

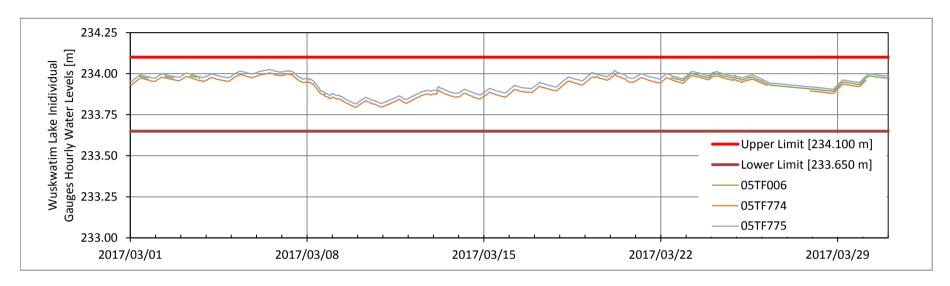
Wuskwatim Lake Mean Daily Water Level (with wind and wave effects eliminated) ranged between 233.83 m and 233.99 m for the month of March (Figure 4).

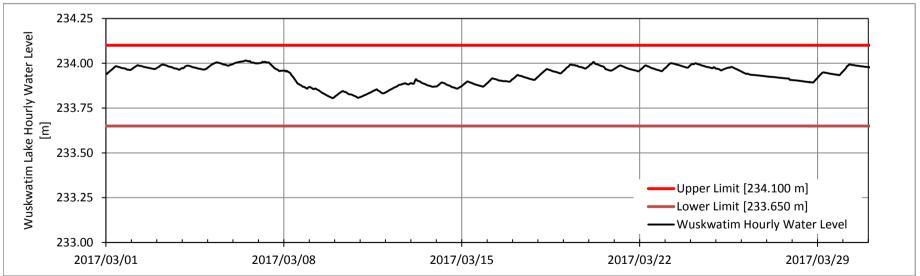
The maximum Birchtree Lake Daily Change in Water Level was 0.09 m (Figure 5)



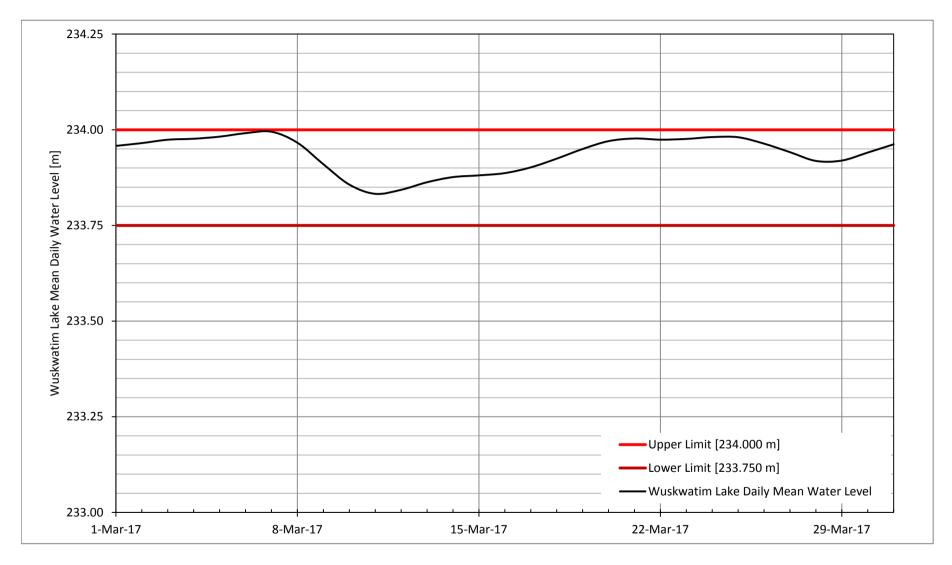


Wuskwatim Generating Station - Wuskwatim Lake Hourly Water Levels Monthly Compliance Report for March 2017



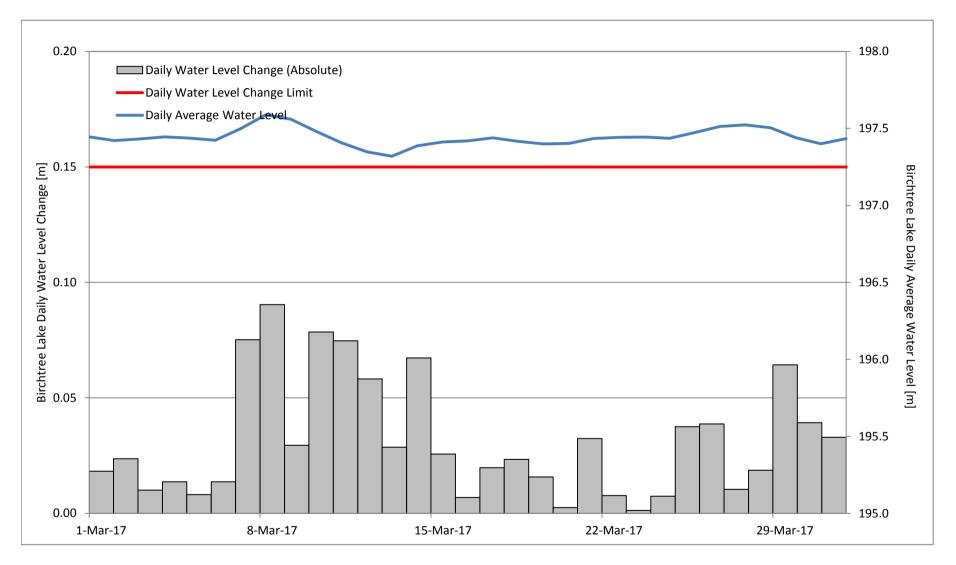


Wuskwatim Generating Station - Wuskwatim Lake Mean Daily Water Level Monthly Compliance Report for March 2017



Note: Wuskwatim Lake Mean Daily Water Level is calculated using Wuskwatim Lake gauges 05TF006, 05TF774, & 05TF775

Wuskwatim Generating Station - Birchtree Lake Daily Water Level Change Monthly Compliance Report for March 2017



Note: The Birchtree Lake Daily Water Level Change is calculated using Birchtree Lake gauges 05TG701, 05TG746

The daily water level change limit is equal to 0.1 m in open water conditions (May 1 to October 31) and 0.15 m in winter conditions (November 1 to April 30)