<u>Wuskwatim Generating Station</u> Monthly Compliance Report for October 2015

Wuskwatim Power Limited Partnership received Environment Act Licence No. 2699 and an Interim Water Power Act Licence in 2006 for the development of Wuskwatim Generating Station. Section 33 of the Environmental Act Licence for the Wuskwatim Generating Station requires regular monthly reporting on the Wuskwatim Hourly Water Level, Wuskwatim Mean Daily Water Level (with wind and wave effects eliminated) and the Birchtree Lake Daily Change in Water Level.

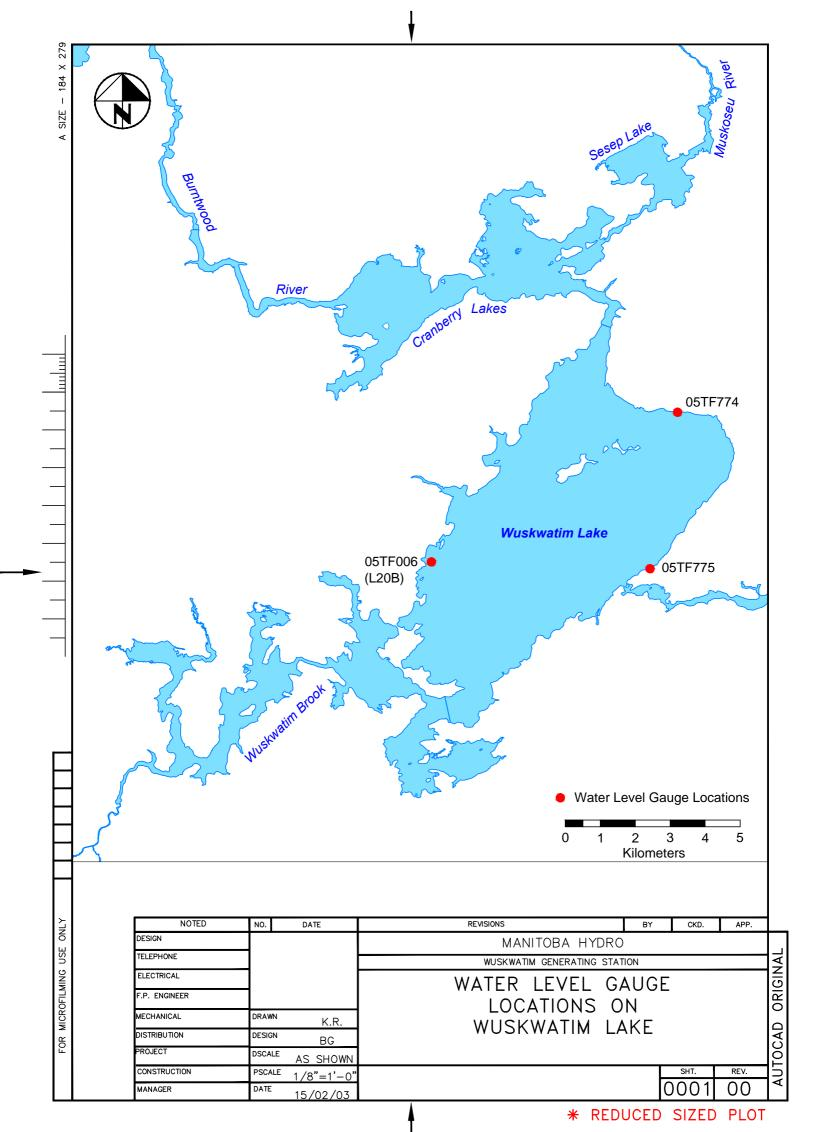
Figure 1 is a general location plan of the Wuskwatim Lake water level gauges used to generate the data for this report. Figure 2 is a general location plan of the Birchtree Lake water level gauges.

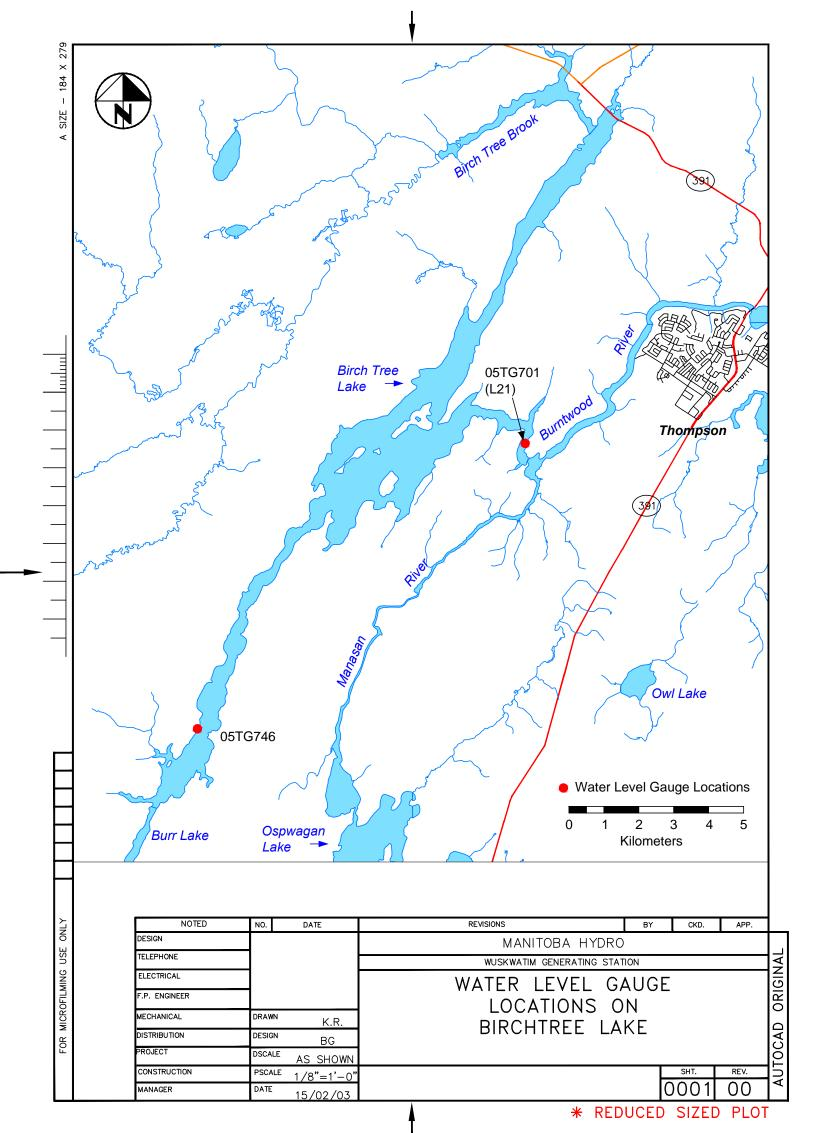
Wuskwatim Lake Hourly Water Levels ranged between 233.77 m and 234 m for the month of October (Figure 3).

Wuskwatim Lake Mean Daily Water Level (with wind and wave effects eliminated) ranged between 233.85 m and 233.92 m for the month of October (Figure 4).

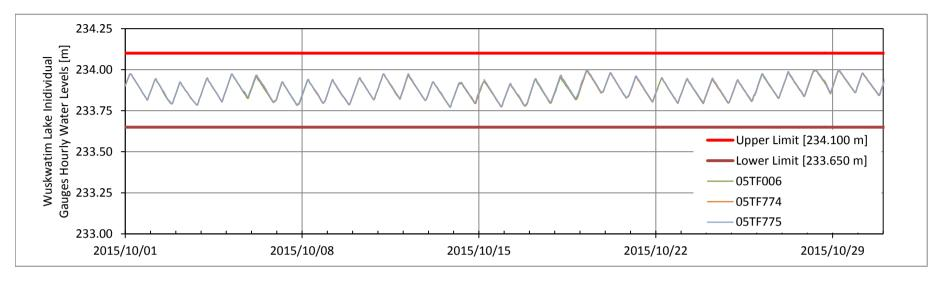
The maximum Birchtree Lake Daily Change in Water Level was 0.075 m (Figure 5)

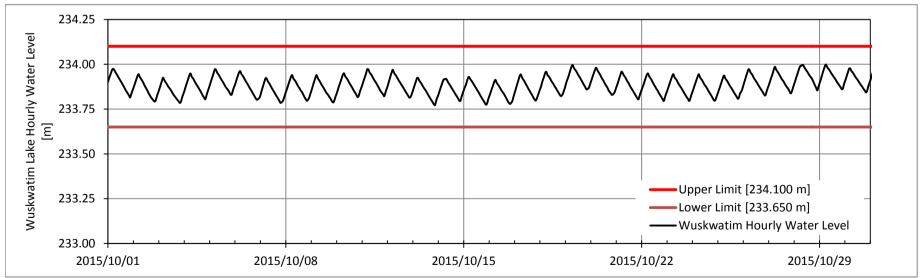
Manitoba Conservation and Water Stewardship were notified of the licence violation.



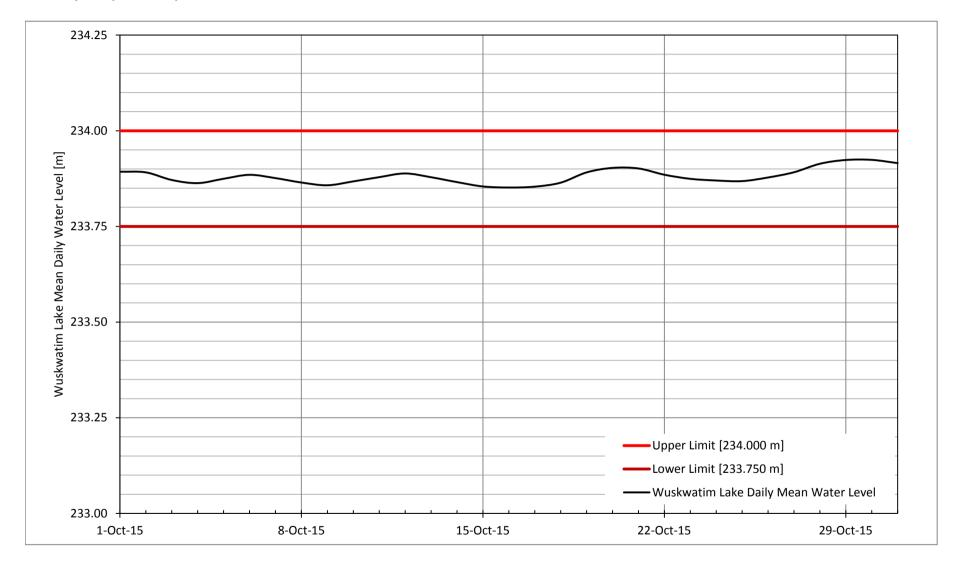


Wuskwatim Generating Station - Wuskwatim Lake Hourly Water Levels Monthly Compliance Report for October 2015



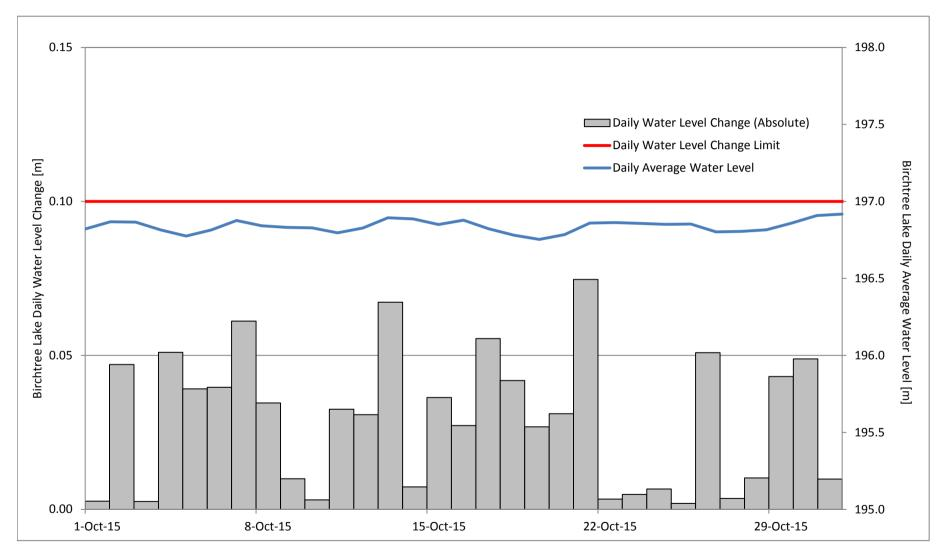


Wuskwatim Generating Station - Wuskwatim Lake Mean Daily Water Level Monthly Compliance Report for October 2015



Note: Wuskwatim Lake Mean Daily Water Level is calculated using Wuskwatim Lake gauges 05TF006, 05TF774, & 05TF775

Wuskwatim Generating Station - Birchtree Lake Daily Water Level Change Monthly Compliance Report for October 2015



Note: The Birchtree Lake Daily Water Level Change is calculated using Birchtree Lake gauges 05TG701, 05TG746

The daily water level change limit is equal to 0.1 m in open water conditions (May 1 to October 31) and 0.15 m in winter conditions (November 1 to April 30)